

RECREATIONAL ACCESS PROGRAM 3 ALLOCATION REQUESTS

Brunswick & Montgomery County and Town of Tappahannock

Recreational Access Projects

- Virginia Code: 33.2-1510 Funding for access roads and bikeways to public recreational and historical sites
- The Recreational Access Program provides localities with allocations to assist in providing adequate access to public recreational and historic sites
- The locality's governing body must pass a Resolution to officially request Recreational Access funding
- The Department of Conservation and Recreation (DCR) or the Department of Historic Resources (DHR) must provide a project recommendation letter

	Maximum Available - State Operated Facility	Maximum Available - Locality Operated Facility
Roadway	\$400,000 (unmatched)	\$250,000 (unmatched), \$100,000 (matched)
Bikeway	\$75,000 (unmatched)	\$60,000 (unmatched), \$15,000 (matched)



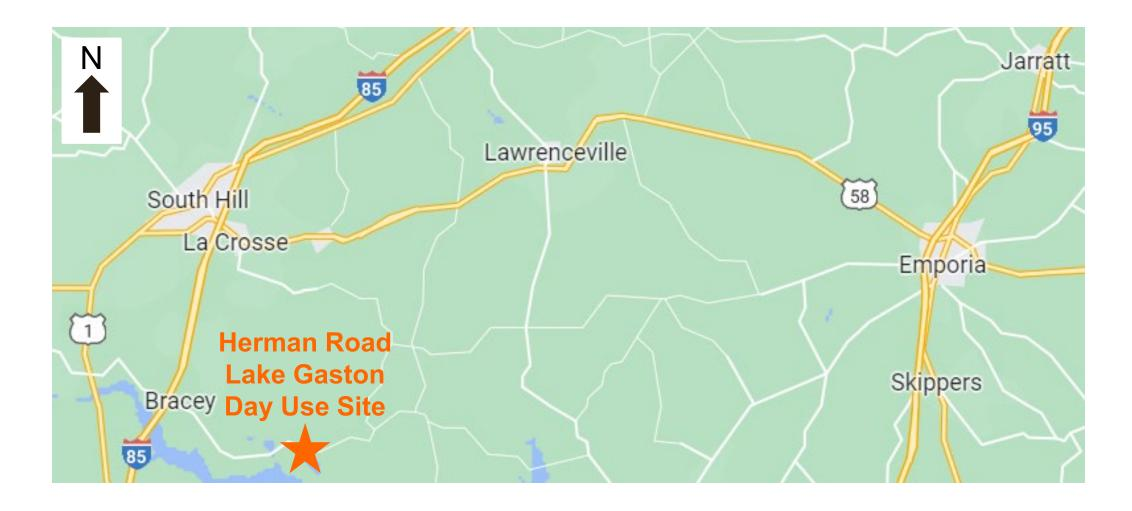
Recreational Access Projects

Three for Review Today:

- BRUNSWICK COUNTY HERMAN ROAD LAKE GASTON DAY USE SITE
- MONTGOMERY COUNTY AUBURN PARK
- TOWN OF TAPPAHANNOCK HOSKINS CREEK PAR



Herman Road Lake Gaston Day Use Site, Brunswick County



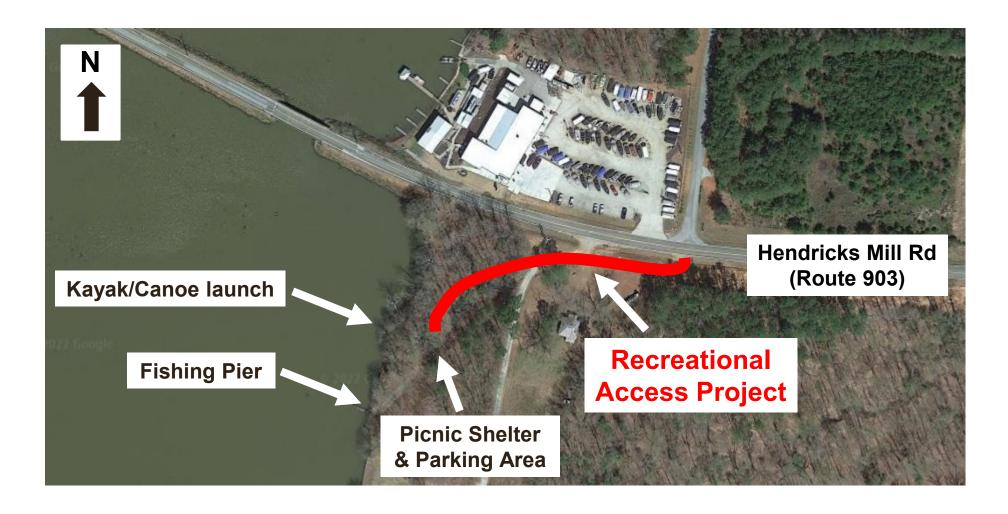


Herman Road Lake Gaston Day Use Site, Brunswick County

- Herman Road Lake Gaston Day Use Site totals 14.6 Acres
- New roadway proposed from Route 903 (Hendricks Mill Rd) to the proposed parking area
 - State Project # RECR-012-800
 - This Recreational Access request is for the construction of a 0.11-mile long,
 24-foot wide access road
 - The new access road will serve as the main park entrance and replace the existing private road entrance on Route 903
 - Brunswick County will administer this project
 - This project has a total estimate of \$450,000
 - Project State Allocation: \$350,000
 - (\$250,000 unmatched, \$100,000 matched)

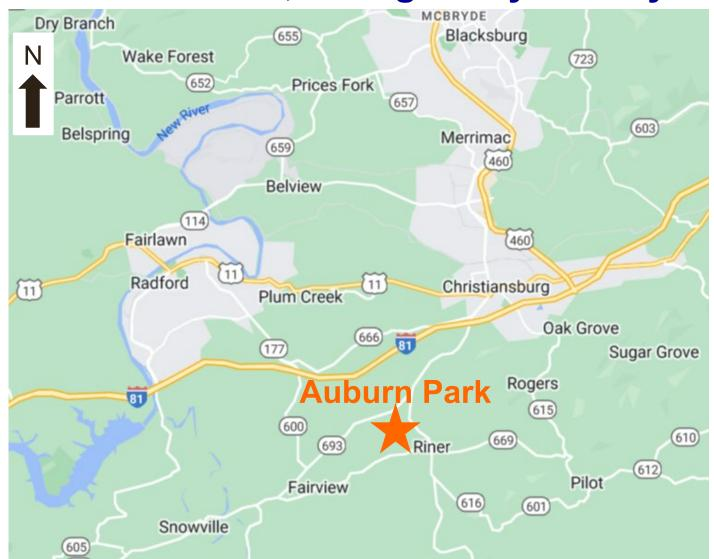


Herman Road Lake Gaston Day Use Site, Brunswick County





Auburn Park, Montgomery County





Auburn Park, Montgomery County

- Auburn Park totals 38 Acres
- New roadway proposed from Route 8 (Riner Rd) to the proposed parking area
 - State Project # RECR-060-877
 - This Recreational Access project request is for the construction of a 0.18-mile long, 24-foot wide access road to Auburn Park
 - The new access road will serve as the main park entrance
 - This project has a total estimate of \$1,231,495
 - Montgomery County will administer this project
 - Project State Allocation: \$350,000
 - (\$250,000 unmatched, \$100,000 matched)



Auburn Park, Montgomery County

AUBURN PARK MASTER PLAN FULL BUILD-OUT

A: FOUR (4) BASEBALL / SOFTBALL FIELDS

B: TWO (2) MULTI-PURPOSE FIELDS

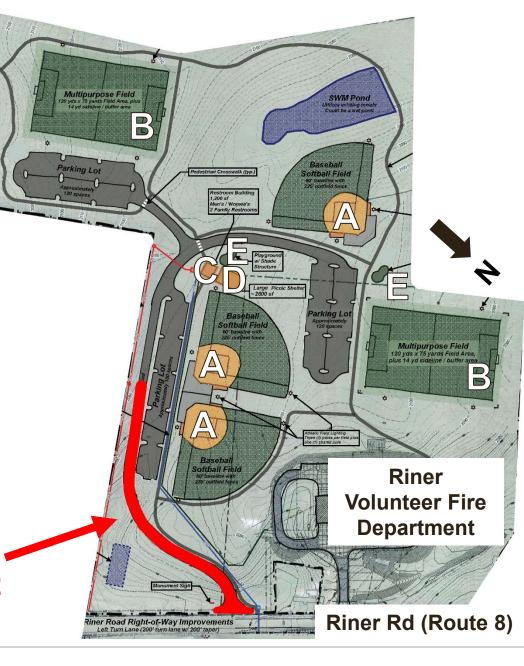
C: ONE (1) RESTROOM FACILITY

D: ONE (1) LARGE PICNIC SHELTER

E: TWO (2) PLAYGROUNDS WITH SHADE STRUCTURES

- PARKING FOR ~340 SPACES WITH LIGHTING
- EXTENSIVE WALKING TRAILS
- ATHLETIC FIELD LIGHTING
- STORMWATER MANAGEMENT

Recreational Access Project



Town of Tappahannock, Hoskins Creek Park



Town of Tappahannock, Hoskins Creek Park

- Hoskins Creek Park totals 6.8 Acres
- New roadway proposed from Route 17 (Tappahannock Blvd) to the roadway's cul-de-sac
 - State Project # RECR-310-174
 - This Recreational Access project request is for the construction of a 0.09-mile long, 24-foot wide access road to Hoskins Creek Park
 - The new access road will serve as the main park entrance and replace the existing entrance on Route 17
 - The Town of Tappahannock will administer this project
 - This project has a total estimate of \$450,000
 - Project State Allocation: \$350,000
 - (\$250,000 unmatched, \$100,000 matched)



Town of Tappahannock, Hoskins Creek Park





Next Steps

- January 2023 meeting, the CTB will be presented with Resolutions proposing to establish three new Recreational Access Projects
 - RECR-012-800, Brunswick County
 - RECR-060-877, Montgomery County
 - RECR-310-174, Town of Tappahannock
- Following CTB approval, VDOT and will enter into a Standard State-Aid Agreement with all three localities
- All three Recreational Access projects will be Locally Administered



