



STATE TRAILS OFFICE UPDATE



Transportation Initiatives – Investment in Trails

General Fund dollars were provided in the State Budgets approved in June 2022 for the planning, development, and construction of multi-use trails throughout the Commonwealth

The CTB to prioritize the funds for:

- New regional trails
- Projects to improve connectivity of existing trail networks
- Provide geographic diversity in the use of such funds

Directs the establishment of a State Trails Office

- Develop a State Trails Plan and State Trails Information Clearinghouse consistent with the January 2022 "Report of Virginia Multi-Use Trails Initiative"
- State Trails Office shall coordinate with the State Trails Advisory
 Committee and the Department of Conservation and Recreation



of Transportation

Transportation Initiatives – Investment in Trails

(in millions)	Previously Provided (2021 Transportation Initiative)	FY 2022 (Chapter 1)	FY 2023 (Chapter 2)	FY 2024 Chapter 2)	Total
General Fund	\$10.0	\$37.5	\$41.5	\$ -	\$89.0
Transportation Alternatives Program (Federal)			7.0	7.0	\$14.0
TOTAL					\$103.0



State Trails Office Update

Staffing

2 Positions Developed and Recruitment Underway

State Trails Plan / Information Clearinghouse

- Consultant secured
- Coordination with DCR & DRPT
- Presentation to Statewide Trails Advisory Committee (STAC) October 27,2022



General Assembly High Priority Trails



Summary information provided in this presentation should be considered <u>preliminary</u>

- Based on current project status and available information
- Development or validation of scope, schedules and cost estimates currently underway using recent CTB allocation
- Ownership and/or maintenance responsibility may not be finalized



Railbanking and Rails to Trails

Railbanking, established in 1983 as an amendment to Section 8(d) of the National Trails System Act, is a voluntary agreement between a railroad company and a trail sponsor to use an out-of-service rail corridor.

- Allows a railroad to divest itself of responsibility for an unneeded rail line
- Trail use is interim until such time as the line is needed again for rail service
- Railbanked corridors has preserved thousands of miles of rail corridors that would otherwise have been abandoned

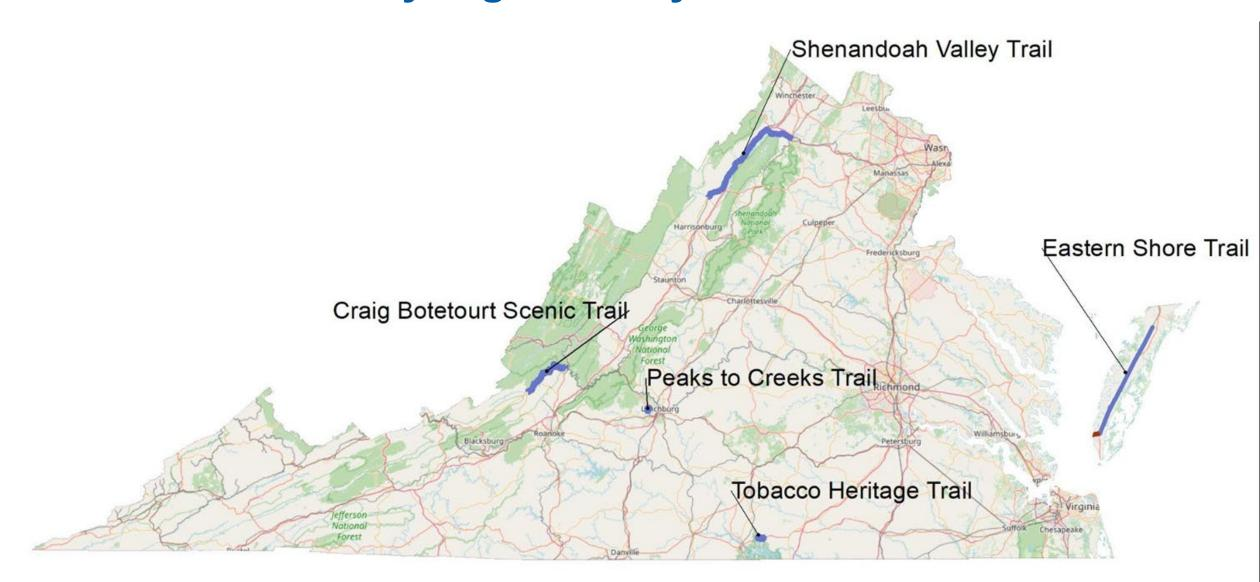
Existing Railbanked Corridors – Eastern Shore Trail & Tobacco Heritage Trail Future Railbanking Anticipated – Shenandoah Valley Trail

Railbanking Process - General Terms

- Rail line owner files for 'abandonment' with the Surface Transportation Board (STB)
- Interim Trails Manager files for Statement of Willingness with the STB
- Conduct Environmental Assessment(s)
- Negotiate terms and execute agreement within 1 year



General Assembly High Priority Trails - Locations





Craig Botetourt Scenic Trail (Rail to Trail)

VDOT District: Salem

Localities: Botetourt County, Craig

County

Length: 26.4 miles

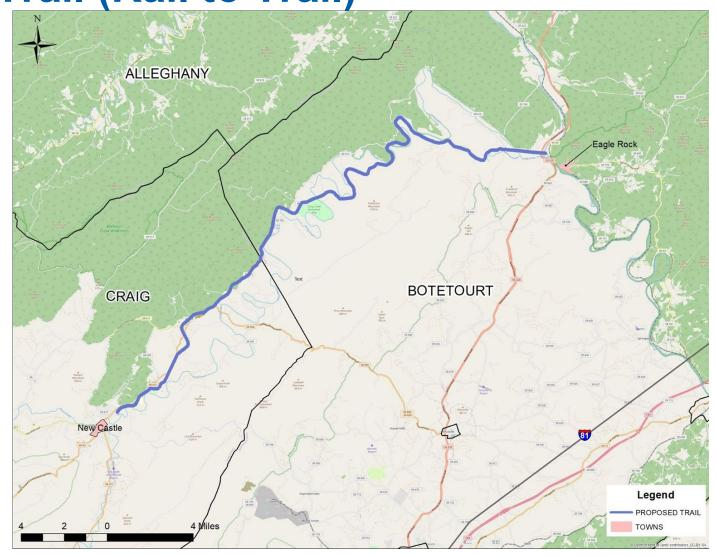
Surface Type: Aggregate

Ownership: TBD (VDOT - Currently)

Maintenance: TBD

Railbanked: N/A

Cost Estimate: TBD





Craig Botetourt Scenic Trail

Background & Updates

- Craig Botetourt Scenic Trail Assessment completed in November 2022
- Botetourt and Craig Counties have each formed stakeholder groups to help guide trail development

Next Steps:

- Upcoming meeting to determine scope of trail
- Confirm project cost estimate



Shenandoah Valley Rail Trail

VDOT District: Staunton

Localities: Rockingham, Shenandoah,

Warren Counties

Length: 48.5 miles

Surface Type: Paved

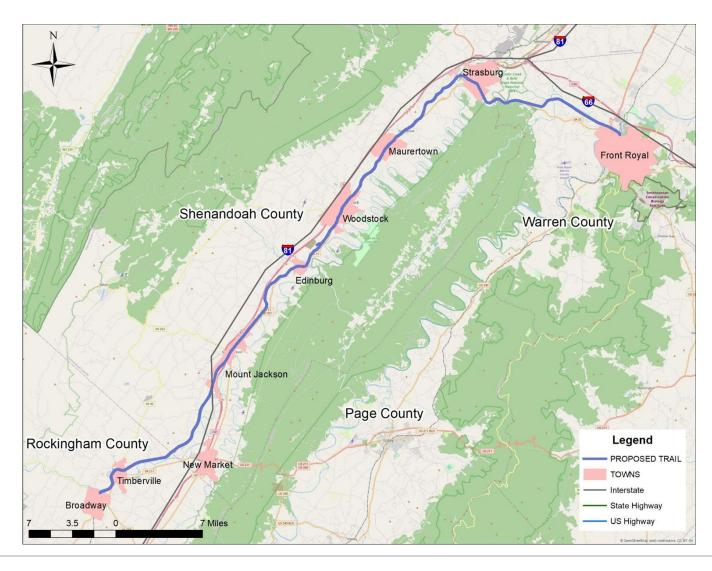
Ownership: TBD (Norfolk Southern -

Currently)

Maintenance: TBD

Railbanked: Potential

Cost Estimate: \$100 – 120M





Shenandoah Valley Rail Trail

Background & Updates

- Feasibility Study completed in November 2021
- 3rd Party discussions occurring with Norfolk Southern pertaining to existing property
- FY23 community funded project Congressional Earmark pending \$3M (for preliminary engineering)

Next Steps:

Formal Proceedings for Railbanking

- Norfolk Southern to file for rail abandonment
- Qualified interim trail manager to enter negotiations



Peaks to Creeks Trail

VDOT District: Lynchburg

Localities: City of Lynchburg

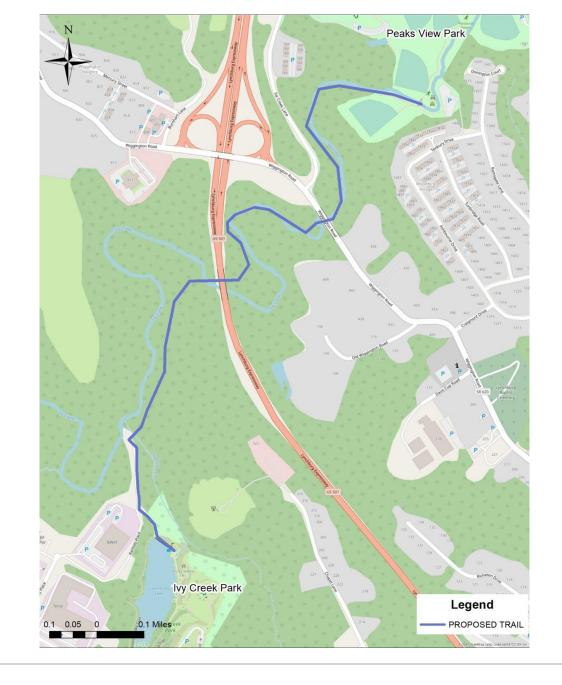
Length: 2.2 miles

Surface Type: Paved

Ownership: City of Lynchburg

Maintenance: City of Lynchburg

Cost Estimate: TBD





Peaks to Creeks Trail

Background & Updates

Feasibility Study completed in 2019 by City of Lynchburg

Next Steps:

Begin Preliminary Engineering



Tobacco Heritage Trail

VDOT District: Richmond

Localities: Mecklenburg County

Length: 2.0 miles

Surface Type: Aggregate

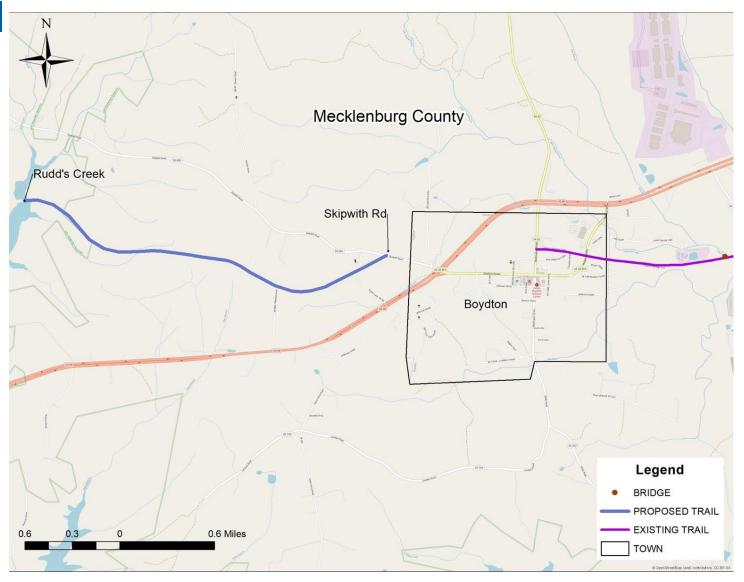
Ownership: Roanoke River Rails to

Trail, Inc.

Maintenance: Roanoke River Rails to

Trail, Inc.

Cost Estimate: TBD





Tobacco Heritage Trail

Background & Updates

- Tobacco Heritage Trail Master Plan is currently being updated; anticipated completion in early 2023
- Initial stakeholder coordination through Southside Planning District Commission (PDC)

Next Steps:

- Begin Preliminary Engineering
- Address Connectivity



Eastern Shore Rail Trail

VDOT District: Hampton Roads

Localities: Accomack County, Northampton County;

includes 12 incorporated towns

Length: 46.3 (49.1 miles with Cape Charles section)

Surface Type: Paved and Aggregate

Ownership: Canonie Atlantic Company

Maintenance: Eastern Shore Rail Trail Foundation

Railbanked: Yes (Eastern Shore Rail Trail Foundation)

Cost Estimate: \$32 - \$40M



Eastern Shore Rail Trail

Background & Updates

- Eastern Shore Rail to Trail Feasibility Study completed in December 2020
- Railbanked in 2020
- Accomack Northampton Planning District Commission submitted 4 separate SMART SCALE round 5 applications
- FY22 \$2.5 Congressional earmark for construction of a 'shared use path' from the Cape Charles park & ride lot (Route 13) to Cape Charles

Next Steps:

Begin Preliminary Engineering



Next Steps

Stakeholder and Public Outreach on State Trails Plan

Priority Trails:

- Continue development or validation of scope, schedules, and cost estimates
- As applicable, determine Preliminary Engineering & Environmental Review Requirements to inform trail planning

