

COMMONWEALTH of VIRGINIA

Commonwealth Transportation Board

W. Sheppard Miller, III Chairperson 1401 East Broad Street Richmond, Virginia 23219 (804) 482-5818 Fax: (804) 786-2940

Agenda item # 5

RESOLUTION OF THE COMMONWEALTH TRANSPORTATION BOARD

September 20, 2023

<u>MOTION</u> <u>Made By:</u> Ms. Hynes, <u>Seconded By</u>: Mr. Kasprowicz

Action: Motion Carried, Unanimously

Locality Land Conveyances, Various Streets City of Alexandria

WHEREAS, section 33.2-907 of the *Code of Virginia* allows the Commonwealth Transportation Board to transfer (convey) to a locality, upon petition of said locality's governing body, real estate acquired incidental to the construction, reconstruction, alteration, maintenance or repair of the primary state highway system, which constitutes a section of public highway, and upon transfer such section of highway shall cease being a part of the primary state highway system; and

WHEREAS, the Commissioner of Highways, at the request of the City of Alexandria, exercised his power and authorized the Virginia Department of Transportation to acquire real estate as right of way for Project 0001-100-102, PE-101, RW-201 from various landowners; and

WHEREAS, an injunction was entered February 26, 1973, in the litigation styled *Live in a Favorable Environment, Inc. v. John Volpe, et al.* (E.D. Va.), which prevented Project 0001-100-102, PE-101, RW-201 from being constructed as originally proposed; and

WHEREAS, the project was ultimately re-designed and constructed as Project 0001-100-102, RW-203; and

WHEREAS, the City of Alexandria has requested by resolution dated June 28, 2022, attached hereto as Appendix A, conveyance of the real estate, which is in the City's Street system and has remained titled in the name of the Commonwealth as a part of the defunct Route 1, Project 0001-100-102, RW-201.

Resolution of the Board Locality Land Conveyances, Various Streets City of Alexandria September 20, 2023 Page 2 of 2

NOW, THEREFORE, BE IT RESOLVED that, in accordance with § 33.2-907 of the *Code of Virginia*, conveyance of the real estate is approved as set forth and upon conveyance, the real estate shall no longer be a part of the primary state highway system, and the Commissioner of Highways is hereby authorized to execute, in the name of the Commonwealth, a deed or deeds conveying the real estate subject to such restrictions as may be deemed appropriate.

####

Commonwealth Transportation Board (CTB) Decision Brief

Locality Land Conveyances, Various Streets City of Alexandria

Issue: The City of Alexandria has requested the conveyance of certain real estate acquired for State Highway Project 0001-100-102, RW-201. CTB approval is required by Va. Code § 33.2-907 (C), which allows the CTB to transfer (convey) to a locality, upon petition of said locality's governing body, real estate acquired incidental to the construction, reconstruction, alteration, maintenance, or repair of the primary state highway system, which constitutes a section of public highway. Upon such transfer, such section of highway shall cease being a part of the primary state highway system.

Facts:

- The Commissioner of Highways, at the request of the City of Alexandria, exercised his power and authorized the Virginia Department of Transportation (VDOT) to acquire real estate as right of way for State Highway Project 0001-100-102, RW-201 from various landowners.
- An injunction was entered February 26, 1973, in the litigation styled *Live in a Favorable Environment, Inc. v. John Volpe, et al.* (E.D. Va.), which prevented State Highway Project 0001-100-102, RW-201 from being constructed as originally proposed.
- The project was ultimately re-designed and constructed as State Highway Project 0001-100-102, RW-203.
- The City of Alexandria has petitioned by Resolution No. 3086, dated June 28, 2022, (attached hereto as Appendix A) for the transfer and conveyance, to the City of Alexandria, of such real estate in the City's street system that has remained titled in the name of the Commonwealth and was acquired for the defunct State Highway Project 0001-100-102, RW-201. (Note that, while Resolution No. 3086 cites to § 33.2-907 (B) as the relevant statutory authority, the conveyance shall proceed pursuant to § 33.2-907 (C) after consultation with the City.)
- This proposed conveyance has been reviewed and approved by VDOT's Northern Virginia District Engineer.

Recommendations: VDOT recommends that the real estate be conveyed to the City of Alexandria. Upon conveyance, such real estate shall cease to be part of the primary state highway system.

Action Required by CTB: The *Code of Virginia* § 33.2-907(C) requires a majority vote of the CTB authorizing the Commissioner to execute the deed. The CTB will be presented with a resolution for a formal vote.

Result, if Approved: If the resolution is approved, the Commissioner will be authorized to execute a deed to convey the real estate to the City of Alexandria.

Options: Approve, Deny, or Defer

Public Comments/Reactions: None

WHEREAS, Section 33.2-907(B) of the Code of Virginia (1950), as amended, authorizes the Commonwealth Transportation Commissioner to acquire rights-of-ways for the construction, reconstruction, alteration, maintenance and repair of public highways within municipalities on projects which are constructed with State or Federal participation and subsequently convey such rights-of-ways to the requesting municipality; and

WHEREAS, Section 33.2-907(B) of the Code of Virginia (1950), as amended, further provides that the Commonwealth Transportation Commissioner may exercise such authority only upon receipt of an official request from the City involved with the project; and

WHEREAS, the Commonwealth Transportation Commissioner has previously exercised such power to acquire the necessary rights-of-ways for Project 0001-100-102, RW201 within the Corporate Limits of the City of Alexandria, and the City of Alexandria now requests that the Commonwealth Transportation Commissioner convey that right of way to the City of Alexandria; and


NOW THEREFORE BE IT RESOLVED BY THE CITY COUNCIL OF THE CITY OF ALEXANDRIA, VIRGINIA

On this date of June 28, 2022, the City Council of the City of Alexandria, Virginia, hereby requests the Commonwealth Transportation Commissioner (the "Commissioner") convey the title to the rights-of-ways and residual properties for Project 0001-100-102, RW201 within the Corporate Limits of said City to the City Council of Alexandria.

Adopted: June 28, 2022

JUST **ILSON MAYOR**

ATTEST:



INDEX OF SHEETS

1. Title Sheet

- 2. Project Location Map
- 3. Mainline Typical Sections
- Ramp Typical Sections (Incl. Sheet 4A)
- Special Cross Sections
- 7. Sheet Index Plan
- 8-9. Geometric Layout Plans
- 10. Alignment Data
- 11-12. Reference Ties
- 13-23. Plans (Incl. Shts. 15 A, B & C & 20 A)

24-33 Profiles

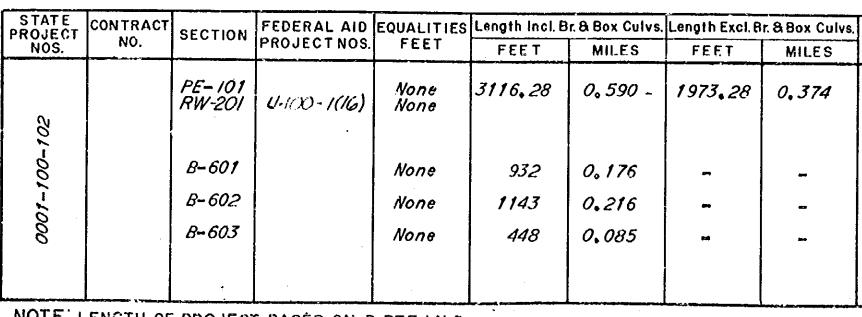
NOTE: • THIS PROJECT IS TO BE CONSTRUCTED IN ACCORDANCE WITH THE VIRGINIA DEPARTMENT OF HIGHWAYS ROAD & BRIDGE SPECIFICATIONS DATED July 1, 1970 AND ROAD DESIGN & STANDARDS DATED July 1, 1972 AND INCLUDING ALL SUBSEQUENT REVISIONS. DESIGN FEATURES RELATING TO CONSTRUCTION OR TO REGULATION AND CONTROL OF TRAFFIC MAY BE SUBJECT TO CHANGE AS DEEMED NECESSARY BY THE DEPARTMENT

CONVENTIONAL SIGNS

.

STATE LINE
COUNTY LINE
CITY, TOWN OR VILLAGE
RIGHT OF WAY LINE
FENCE LINE
UNFENCED PROPERTY LINE
FENCED PROPERTY LINE
TRAVELED WAY
GUARD RAIL
RETAINING WALL
RAILROADS
BASE OR SURVEY LINE
ž.

LEVEE OR EMBANKMENT	اللہ 1000 - 1000 - 1000 - 1000 - 1000	<u> </u>	
BRIDGES			
CULVERTS		- •	
DROP INLET			
TROLLEY POLES			4
POWER POLES	R	- 6	
TELEPHONE OR TELEGRAPH POLES	à		- I
MARSH	•		T
HEDGE			2.
WOODS			
GROUND ELEVATION			[
GRADE ELEVATION			
POLES WITHIN CONSTRUCTION LIMITS	<u>PATVE 198</u>	+	



NOTE: LENGTH OF PROJECT BASED ON & RTE.IN.B.

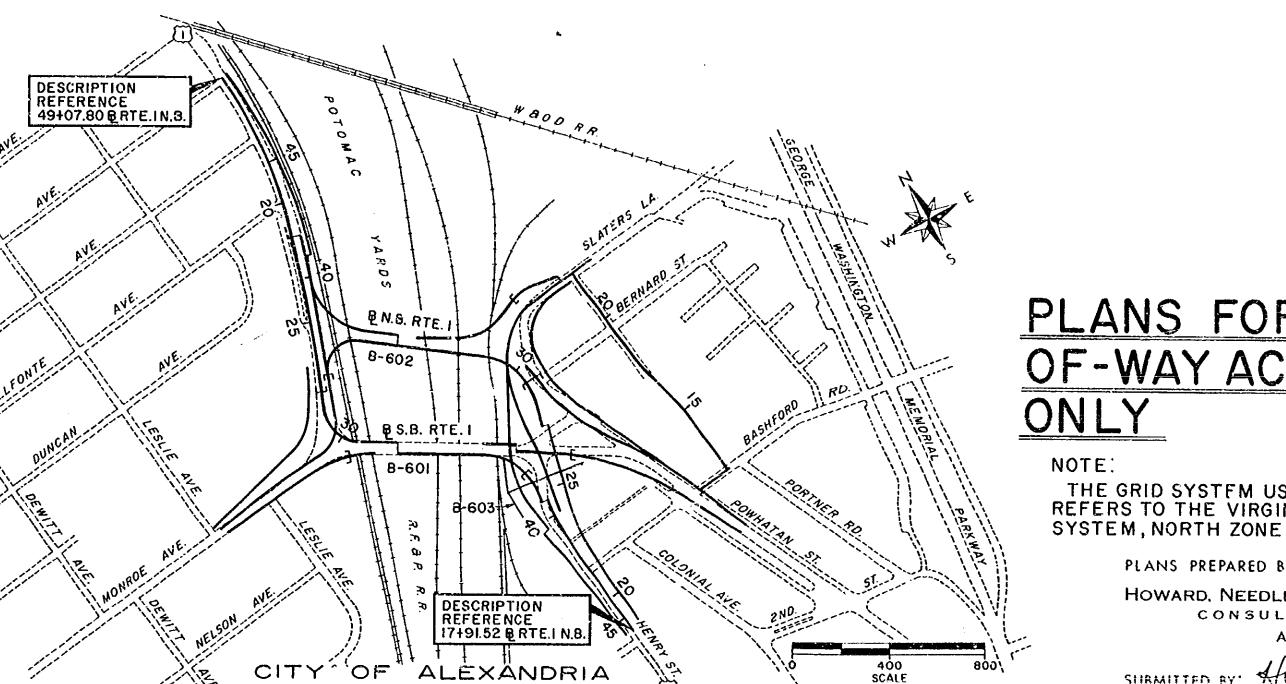


COMMONWEALTH OF VIRGINIA

DEPARTMENT OF HIGHWAYS

PLAN AND PROFILE OF PROPOSED STATE HIGHWAY

CITY OF ALEXANDRIA FROM: 0.066 MI. SOUTH INTERSECTION HENRY STREET AND BASHFORD ROAD **TO: INTERSECTION JEFFERSON DAVIS** HIGHWAY AND WINDSOR AVENUE US ROUTE 1 POTOMAC YARDS BRIDGE AND APPROACHES



ΤΥΡΕ

PROJECT

RW

Bridge

Bridge

Bridge

in the state with a shear of a

THE CONTRACTOR OF THE STATE OF THE

Contraction of the second s

MILES

-

DESCRIPTION

From 0066MiSouth of Intersection of Henry Street and Bashford Rd. To Intersection of Jefferson Davis Highway and Windsor Avenue

Southbound Lanes over R.F.&P. R.R.

Northbound Lanes over R.F.BP. R.R.

Pedestrian Overpass

FOR DE	MOLITION OF BU
CONT. NO.	SHEET N
I	1. AA, 13. 14, 16, 22
	ی ونی این این این این این این این این این ا

SURMITTED BY!

SHEET 16 & 17 Added She 3,13 <u>13</u> 32 16,17 17 -

FEET

None None

None

None

None

FEET

3116,28

932

1143

448

MILES

0.590 -

0.176

0.216

0.085

FEET

-

-

848

1973,28 0,374

and the second second

LIMITED ACCESS HIGHWAY By resolution of City Council, City of Alexandria dated Aug. 11.1976

3 B.P.I	STATE	FE	DERAL AID	STATE		SHEET	TOTAL	
REG. N	0.	ROUTE	PROJECT	ROUTE	PROJECT : PRO	NO,	SHEET	
2	VA.		U-100-1(16)	1	0001-100-102, 2027 0001-100-102, PE-00		3 8	
L								

DESIGN CLASSIFICATION										
URBAN-DIVIDED-ROLLING										
RTC. I EAST RTE. I WEST POWHATAN ST. MONROE ST.										
ADT-1980	18,500	4 27,000	14,000	11,850						
DHV	1,370	2,450	1,100	900						
D	59%	82%	6!%	67%						
T	9%	9%	9%	9%						
ADT-1990	27,200	42,200	20,000	20,100						
DHV	2,720	4,220	2,000	2,010						
D	57%	57%	56 %	59%						
Т	11%	11%	11%	11%						
V	30 MPH	30MPH	25 MPH	25 MPH						



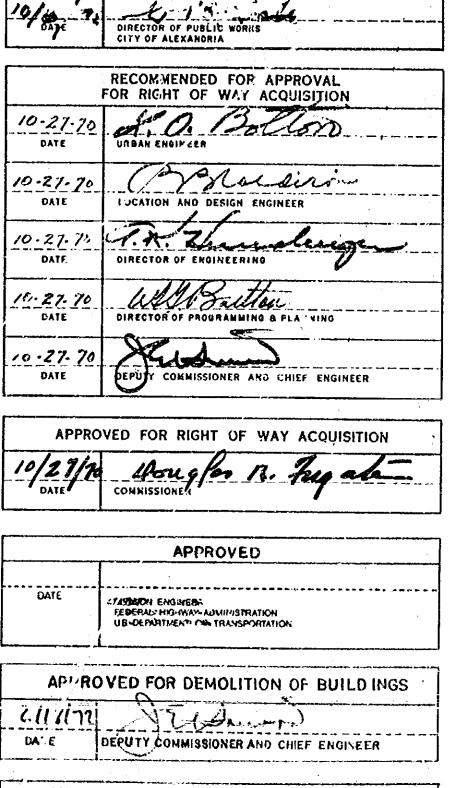
THE GRID SYSTEM USED ON THIS PROJECT REFERS TO THE VIRGINIA PLANE COORDINATE

PLANS PREPARED BY:

HOWARD, NEEDLES, TAMMEN & BERGENDOFF CONSULTING ENGINEERS

ALEXANDRIA, VA HC. Landers

	FLANS REVISED										
NO.	DATE	SHEET NO.	DATE								
22	3.29.71	······································									
	9-28-71										
	11-17.71										
ارد. راد استنجاب محمد	12-20-71										
let . 4 1		<u> </u>									
	3.1.72										
	3-29-72										
	5-15-72										
	5-18-72		- AT #								
	5-21-74										
	1-20-78	-									
-		••.									



APPROVED

APPROVED FOR DEMOLITION OF BUILDINGS ----DATE *++SFL-H ENGINEER FC DEM LE HIGHWAY ACMINISTRATION *_____GARTMENT OF TRUNSPORTATION

65

Right of Way and Utilities



Conveyance Report

Report Date: 7/28/2023 12:00:00 AM

Project Number			UPC City / County			District			
	0001-100-102, R201		N/A		Alexandria		Northern Virginia		
Parcel	Parcel Name	Plan Sheet	Instrument Type	Record Dt.	Recordation Reference	Plat Book	Plat Page	Comments	
1	Chaiken, Albert and Eva W.	1	Certificate	6/25/1970	Deed Book: 711, Page: 486	1	263		
			Final Order	4/19/1971	Deed Book: 722, Page: 158				
2	Androus, A.T.	1	Certificate	12/18/1970	Deed Book: 718, Page: 229	1	264		
			Final Order	8/4/1971	Deed Book: 727, Page: 295				
3	Epstein, Alvin and Louella	1	Deed	5/9/1969	Deed Book: 698, Page: 137	1	259		
5	Williams, Ralph E. and Myatte V.	13	Deed	12/28/1971	Deed Book: 746, Page: 785	1	307		
7	Goodman, Harry and Sara T.	13	Deed	1/7/1972	Deed Book: 739, Page: 146	1	294		
8	Gallagher, Raymond and Mary B.	13	Deed	4/21/1972	Deed Book: 743, Page: 464	1	300		
16	Johnson, Morris L.	14	Deed	6/8/1972	Deed Book: 742, Page: 629			Plan sheet recorded behind the deed, and is not recorded in the State Highway Plat Book.	
19	Griffin, Arthur P. and Anna A.	16, 29	Certificate	1/7/1972	Deed Book: 736, Page: 150	1	284		
			Final Decree	4/24/1972	Deed Book: 739, Page: 690				
22	Dowell, Joyce Ann and Clarence	17	Certificate	9/15/1972	Deed Book: 747, Page: 651	1	308		
			Final Decree	10/22/1973	Book: 11, Page: 107				
23	Hinkle, Frances M.	16	Deed	1/31/1972	Deed Book: 745, Page: 499	1	306		
24	Cox, A. Melville and Anita T.	17	Deed	4/13/1973	Deed Book: 771, Page: 615	1	317		
25	Roberts, Edward J. Jr. and Naomi S.	17	Deed	2/14/1973	Deed Book: 740, Page: 495	1	297		
27	Potomac Cast Stone, Inc.	14	Deed	4/17/1972	Deed Book: 743, Page: 323			Plan sheet recorded behind the deed, and is not recorded in the State Highway Plat Book.	
29	Shepard, Lila Carter	17	Deed	2/28/1972	Deed Book: 748, Page: 323	1	312		
31	Faegelson, Bernard M.	20	Certificate	1/21/1972	Deed Book: 738, Page: 78	1	287		
			Final Order	8/13/1991	Book: 1137, Page: 1198				
51	McIlvaine, James L. and Lillian	22	Deed	3/29/1972	Deed Book: 742, Page: 277	1	299	Less and Except portion conveyed to the City of Alexandria by deed dated November 10, 2015.	
52	City of Alexandria, Sanitation Authority	22, 23	Deed	6/22/1972	Deed Book: 744, Page: 596	1	301, 302	Less and Except portion conveyed to the City o Alexandria by Deed dated November 10, 2015. Another portion conveyed to Howell Properties, LLC by Deed dated November 15, 2012.	

Right of Way and Utilities

Conveyance Report

Report Date: 7/28/2023 12:00:00 AM

Page 2

	Project Number	UPC		City / County			District	
	0001-100-102, R201	N/A		Alexandria			Northern Virginia	
Parcel	Parcel Name	Plan Sheet	Instrument Type	Record Dt.	Recordation Reference	Plat Book	Plat Page	Comments
53	Cohen, William and Rosalie	14	Certificate	1/6/1972	Deed Book: 735, Page: 446	1	283	
			Final Decree	3/25/1974	Deed Book: 773, Page: 832			
54	Epstein, Alvin and Louella	17	Certificate	3/14/1972	Deed Book: 738, Page: 652	1	289	
			Final Order	3/7/1973	Book: 74, Page: 144			
57	Shapiro, Florence Auslander	22	Certificate	2/14/1972	Deed Book: 737, Page: 179	1	286	
			Final Order	6/26/1972	Book: 78, Page: 826			
59	Sadouskas, Anthony J.	15	Certificate	3/17/1972	Deed Book: 739, Page: 5	1	291	
			Final Decree	3/29/1974	Deed Book: 774, Page: 288			
62	Roberts, Edward J. Jr. and Naomi S.	17	Deed	5/15/1972	Deed Book: 740, Page: 449	1	298	