

COMMONWEALTH of VIRGINIA Office of the SECRETARY of TRANSPORTATION

VTrans 2040

Nick Donohue
Deputy Secretary of Transportation
March 19, 2014









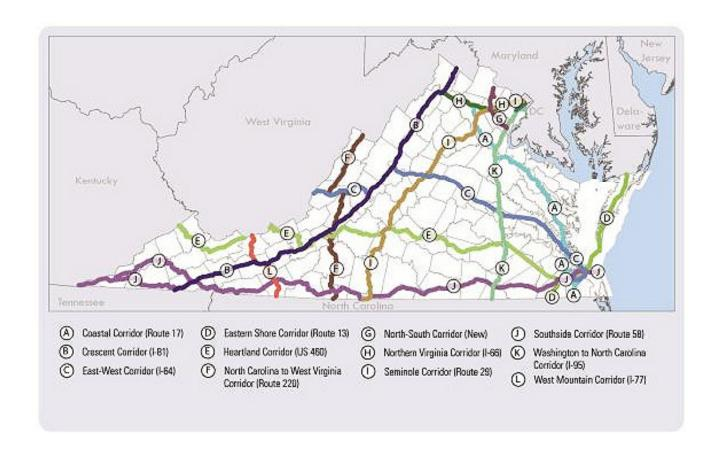




VTrans 2040: What's included

- Conduct a comprehensive review of statewide transportation needs setting forth an assessment of multimodal capacity needs for
 - All corridors of statewide significance
 - Regional networks
 - Improvements to promote urban development areas
- Plan shall promote economic development, intermodal connectivity, environmental quality, accessibility for people and freight, and transportation safety

Corridors of Statewide Significance



Regional Networks

Intent is to focus on multimodal network that facilitates intra-regional travel within urbanized areas Work will be undertaken to define and identify elements of regional networks

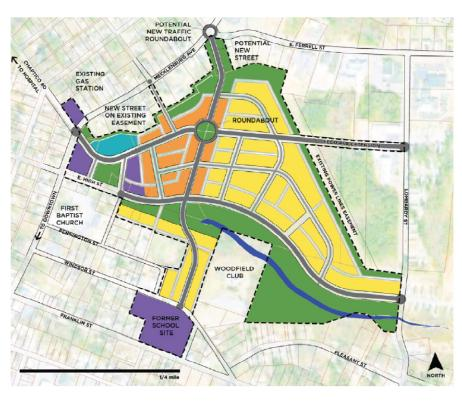
Urban Development Areas

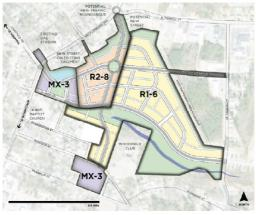
- Areas voluntarily designated by local governments as priority areas for future economic growth pursuant to 15.2-2222.1
- Must contain transportation efficient land use principles, including
 - Mixed-use land use
 - Interconnected streets
 - Moderately compact growth

Urban Development Areas

- Currently designated in both rural and urban areas. Examples include:
 - Cumberland County
 - Dinwiddie County
 - Fauquier County
 - Gloucester County
 - Mecklenburg County
 - Stafford County
 - City of Martinsburg
 - Town of Blacksburg

Urban Development Areas: Mecklenburg County/Town of South Hill





Neighborhood Street

The Neighborhood Street is a major local street intended for use where the predominant character is residential. This street is used to connect residential neighborhoods.



Urban Development Areas: Fauquier County

Weekend Edition

4TH YEAR ... No. 43

PHONE (540) 347-4222

FRIDAY, OCTOBER 22, 2010

WORLDWIDE AT WWW.FAUQUIER.COM

Marshall 'gateway' plan gets Oct. 28 public hearing

Residents, merchants, landowners support project

By Don DEL Rosso Times-Democrat Staff Write-

Fauquier planning commissioner Adrienne Garreau cannot say enough good about a land-use concept for the Winchester Road entrance to Marshall.

Prepared during a two-day public Prepared during a two-day public versions of the workshop, the proposed design calls for pred a map depicting the proposed mixed uses (retail, office, industrial and some residential) on a grid street pattern with plenty of podestrian access, term with plenty of podestrian access, despecially along Winchester Road to Main Street.

More than 50 people - many of

them Marshall merchants, landowners and residents - contributed ideas dur-ing the Oct. 1 and 2 workshop at the Marshall Community Center.

Design consultants Renaissance Planning Group of Charlottesville and Herd Planning & Design Ltd. Inc. of Leesburg led the workshop and pre-

See GATEWAY, Page A5

I think It's a great concept. I think they figured out some sticky elements we couldn't. And I think they figured them out elegantly.











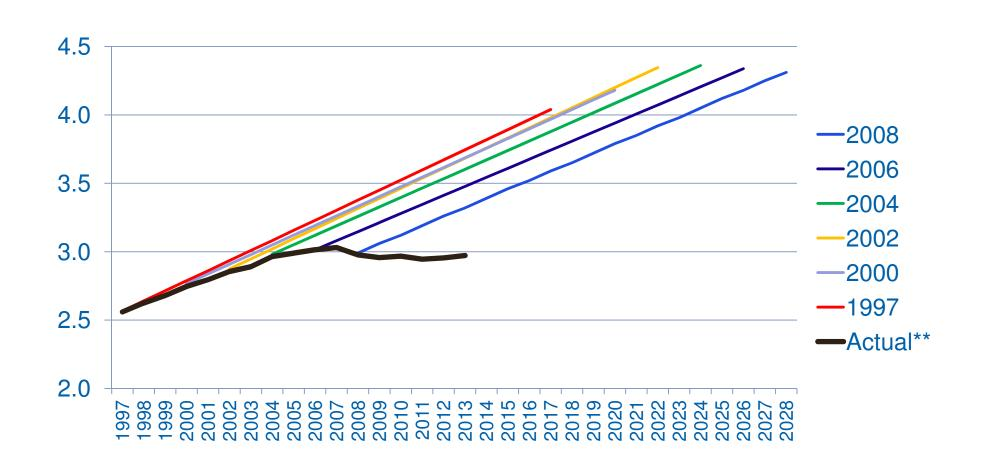
VTrans 2040 Vision

- Serves as the policy document that will guide project selection in the VTrans Multimodal Transportation Plan
- Steps include
 - Trends analysis
 - Vision and Goals
 - Guiding Principles
- Target completion date of early 2015

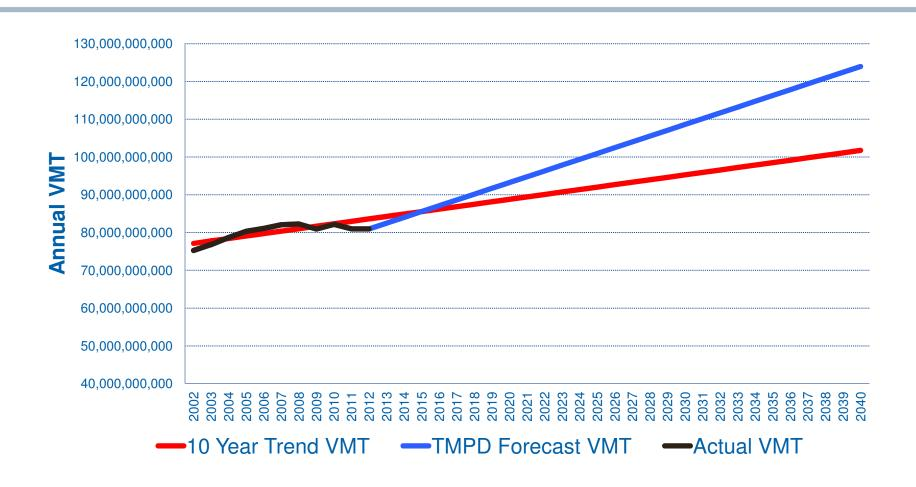
VTrans 2040 Vision

- Trends analysis will examine the following trends:
 - Demographics, including type and location of communities
 - Travel preferences
 - Transportation demands of major economic generators
 - Goods movement patterns
 - Technological innovations
 - Environmental quality

National Vehicle Miles Traveled: Actual versus Projections



Projected Vehicle Miles Traveled in Virginia



Other Recent Trends

- Percent of people aged 20 to 34 without licenses has increased by 50%
- Multifamily housing represented 25% of all housing completed last year
- Majority of respondants surveyed by National Association of Realtors indicated preferences for walkable communities with mixed-uses
- Analysis of housing values by National Association of Realtors and APTA found that the sales price of residential properties near transit out performed other housing by 41% over last five years

VTrans Multimodal Surface Transportation Plan

- Will be developed after the VTrans 2040 Vision plan is completed
- Plan contains specific projects based on the policies adopted in the VTrans 2040 Vision
- Target completion date is early 2016
- Will be the first statewide plan to fully incorporate performance-based planning

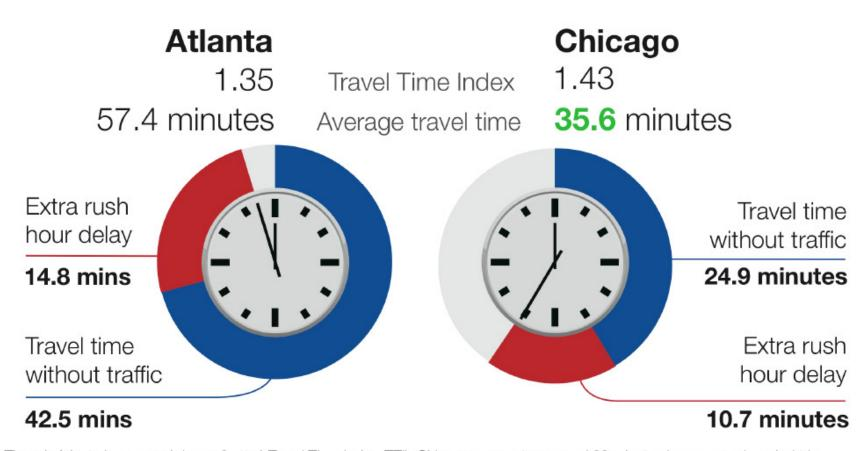
What is Performance-Based Planning?



Performance-Based Planning

- Performance-based planning involves
 - Determining goals for the future
 - Setting targets for performance measures
 - Examining how different policy and investment decisions could impact the ability to achieve the targets
 - Adopting policies that best help the Commonwealth achieve these targets
 - Track whether investments resulted in expected outcome

Performance-Based Planning



Though Atlanta has a much lower (better) Travel Time Index (TTI), Chicago commuters spend 20 minutes less per peak period trip.

Performance-Based Planning

Denver 1982

1.09

50.6 minutes

46.4 mins

4.2 mins

Travel Time Index

Average travel time

Travel time without traffic

Extra rush hour delay

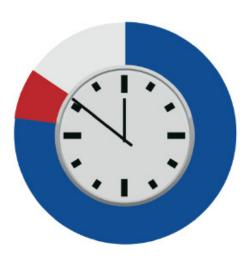
Denver 2007

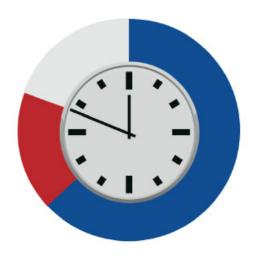
1.31

49.6 minutes

37.9 minutes

11.7 minutes





Implications for House Bill 2

- House bill 2 establishes screening process for projects before prioritization
- Projects must demonstrate that they meet a capacity need identified in the statewide longrange plan for one of the following:
 - Corridor of statewide significance
 - Regional networks
 - Improvements to promote urban development areas

VTrans 2040: Moving Forward

- CTB will receive regular updates on progress and will be asked for input at key decision points
- Office of Intermodal Planning and Investment will be working with key stakeholders and hosting public meetings to increase awareness of this process and solicit input