

COMMONWEALTH of VIRGINIA

Commonwealth Transportation Board

Shannon Valentine Chairperson 1401 East Broad Street Richmond, Virginia 23219

(804) 786-2701 Fax: (804) 786-2940

Agenda item #1

RESOLUTION OF THE COMMONWEALTH TRANSPORTATION BOARD

July 14, 2020

MOTION

<u>Made By:</u> Ms. DeTuncq, <u>Seconded By:</u> Mr. Yates <u>Action:</u> Motion Carried, Unanimously

<u>Title: Limited Access Control Changes</u>
<u>Route 15/29 (James Madison Highway)</u>
<u>Fauquier County</u>

WHEREAS, Route 15/29 (James Madison Highway) and Route 17 Interchange in Fauquier County were designated as a Limited Access Highway by the Commonwealth Transportation Board (CTB) on June 17, 1999; and

WHEREAS, in connection with State Highway Project 0015-030-117, RW-201, the Commonwealth acquired certain limited access control easements from William B. Bayne, Jr, et al., by Certificate dated March 17, 2008, recorded in Deed Book 1290, Page 2476, and concluded by Order dated November 30, 2012, in Deed Book 1414, Page 4; from J.K. Development, LLC, by Certificate dated April 2, 2008, recorded in Deed Book 1292, Page 1134, and concluded by Order dated September 9, 2009, recorded in Deed Book 1327, Page 2497; and from Pangiotis L. Lindarkis, et al., by Deed dated June 20, 2008, recorded in Deed Book 1301, Page 2175; all being recorded in the Office of the Clerk of Circuit Court of the County of Fauquier; and

WHEREAS, VVA – Opal, LLC has requested a break in limited access control along Route 15/29 (James Madison Highway) to construct a commercial entrance to serve as right-in/right-out access to and from their planned convenience store and gas station, Royal Farms, onto the existing limited access right of way of Route 15/29 (James Madison Highway), approximately 351 feet south of the Route 687 (Opal Road) and Route 15/29 (James Madison Highway) intersection, which requires the closure of the two existing entrances on Route 15/29 (James Madison Highway) and a third entrance on Route 687 (Opal Road); and

Resolution of the Board Limited Access Control Changes Route 15/29 (James Madison Highway) Fauquier County July 14, 2020 Page 2 of 3

- **WHEREAS**, the requested break in limited access control is 118.49 feet in length along the proposed limited access control line of the southbound lane of Route 15/29 (James Madison Highway), between stations 745+02.06 (Route 15/29 SBL centerline) and 746+20.55 (Route 15/29 SBL centerline), is shown on Attachment A and on Sheet 6 of the plans for State Highway Project 0015-030-117, RW-201; and
- **WHEREAS**, the requested extension of the proposed limited access control along Route 15/29 (James Madison Highway) and Route 687 (Opal Road), between station 747+21.84 (Route 15/29 SBL centerline) and station 303+43.90 (Route 687 centerline), is shown on Attachment A, and on Sheets 6,7, and 7B of the plans for Station Highway Project 0015-030-117, RW-201; and
- **WHEREAS**, the County of Fauquier, by resolution 19-079 dated June 13, 2019, endorses the limited access control changes (LACCs); and
- WHEREAS, the Virginia Department of Transportation's (VDOT's) Culpeper District has determined, with the Chief Engineer concurring, that the proposed break in the limited access control of Route 29/15 will have minimal impact on the operation of the Route 15/29 (James Madison Highway) right of way; and that the proposed LACCs are appropriate from a safety and traffic control standpoint based upon a Global Traffic Analysis, dated March 20, 2020, prepared by Kittelson & Associates, Inc; and
- **WHEREAS**, VDOT's Culpeper District has determined the location of the proposed LACCs are not within an air quality maintenance or non-attainment area. In addition, the environmental impact analysis was reviewed and approved by the Culpeper District and there will be no adverse environmental impacts; and
- **WHEREAS,** public notices of willingness to hold a public hearing and to receive public comment were posted in the *Fauquier Times* newspaper on May 6, 2020, and May 13, 2020; and
- **WHEREAS**, the requestor will be required to convey to VDOT limited access easements along Route 15/29 (James Madison Highway), to close two existing entrances, and along Route 687 (Opal Road), to close one existing entrance; and
- **WHEREAS**, compensation shall be paid by the requestor in consideration of the LACCs and the related easements to be conveyed, as determined by the Commissioner of Highways or his designee; and
- **WHEREAS**, all right of way, engineering, construction, and necessary safety improvements shall meet all VDOT standards and requirements; and
- **WHEREAS**, all costs of engineering and construction, including all necessary safety improvements, will be borne by the requestor; and

Resolution of the Board Limited Access Control Changes Route 15/29 (James Madison Highway) Fauquier County July 14, 2020 Page 3 of 3

WHEREAS, the requestor will be required to obtain a land use permit prior to any activity within the Route 15/29 (James Madison Highway) limited access right of way; and

WHEREAS, VDOT has reviewed the requested LACCs and determined that all are in compliance with § 33.2-401 of the *Code of Virginia* and that the requirements of 24 VAC 30-401-20 have been met; and

WHEREAS, VDOT recommends approval of the LACCs as shown on the attached exhibits.

NOW, THEREFORE, BE IT RESOLVED, in accordance with § 33.2-401 of the *Code of Virginia* and Title 24, Agency 30, Chapter 401 of the *Virginia Administrative Code*, that the CTB hereby finds and concurs in the determinations and recommendations of VDOT made herein, subject to the above referenced conditions.

BE IT FURTHER RESOLVED, the Commissioner of Highways is authorized to take all actions and execute any and all documents necessary to implement such changes.

####

CTB Decision Brief Route 15/29 (James Madison Highway) Fauquier County Limited Access Control Changes

Issue: VVA – Opal, LLC, has requested a break in limited access control along Route 15/29 (James Madison Highway) to construct a commercial entrance to serve as direct access to and from their planned convenience store and gas station, Royal Farms, onto the existing limited access right of way of Route 15/29 (James Madison Highway), approximately 351 feet south of the Route 15/29 (James Madison Highway) and Route 687 (Opal Road) intersection, requiring the closure of two existing entrances on Route 15/29 (James Madison Highway) and a third entrance on Route 687 (Opal Road). These limited access control changes require approval of the Commonwealth Transportation Board (CTB) pursuant to § 33.2-401 of the *Code of Virginia* and 24 VAC 30-401-20 of the *Virginia Administrative Code*

Facts:

- Route 15/29 (James Madison Highway) and Route 17 Interchange in Fauquier County was designated as a Limited Access Highway by the Commonwealth Transportation Board (CTB), on June 17, 1999.
- In connection with State Highway Project 0015-030-117, RW-201 the Commonwealth acquired certain limited access control easements from William B. Bayne, Jr, et al., by Certificate dated March 17, 2008, recorded in Deed Book 1290, Page 2476 and concluded by Order dated November 30, 2012, in Deed Book 1414, Page 4; from J.K. Development, LLC, by Certificate dated April 2, 2008, recorded in Deed Book 1292, Page 1134, and concluded by Order dated September 9, 2009, recorded in Deed Book 1327, Page 2497; and from Pangiotis L. Lindarkis, et al., by Deed dated June 20, 2008, recorded in Deed Book 1301, Page 2175; all being recorded in the Office of the Clerk of Circuit Court of the County of Fauquier.
- The requested break in the limited access control is 118.49 feet in length, along the proposed limited access control line of the southbound lane of Route 15/29 (James Madison Highway) between stations 745+02.06 (Route 15/29 SBL centerline) and 746+20.55 (Route 15/29 SBL centerline).
- The requested extension of the proposed limited access control is along Route 15/29 (James Madison Highway) and Route 687 (Opal Road), between station 747+21.84 (Route 15/29 SBL centerline) and station 303+43.90 (Route 687 centerline), as shown on as shown on Attachment A, and Sheets 6, 7, and 7B of the plans for Station Highway Project 0015-030-117, RW-201.
- These changes are not covered by the General Rules and Regulations of the CTB, 24 VAC 30-21, or by the Land Use Permit Regulations, 24 VAC 30-151, thus requiring action by the CTB.
- The written determination of the Chief Engineer regarding this proposed project is attached for your consideration.
- The County of Culpeper, by resolution 19-079 dated June 13, 2019, supports the limited access control changes (LACCs).

CTB Decision Brief Limited Access Control Change Route 15/29 (James Madison Highway) County of Fauquier July 14, 2020 Page 2 of 2

- VDOT's Culpeper District has determined, with the Chief Engineer concurring, that the proposed break in the limited access control of Route 15/29 (James Madison Highway) will have no impact on the operation of the Route 15/29 (James Madison Highway) right of way, and the proposed LACCs are appropriate from a safety and traffic control standpoint based upon the Global Traffic Analysis Technical Memorandum, dated March 20, 2020, prepared by Kittelson & Associates, Inc.
- VDOT's Culpeper District has determined the location of the proposed LACCs are not within an air quality maintenance or non-attainment area. In addition, the environmental impact analysis was reviewed and approved by the Culpeper District and there will be no adverse environmental impacts.
- Public notices of willingness for hearings/comment were posted in the *Fauquier Times* newspaper on May 6, 2020 and May 13, 2020; with two comments received.
- Compensation shall be paid by the requestor in consideration of the LACCs and the related easements to be conveyed, as determined by the Commissioner of Highways or his designee.
- Requestor will be required to convey, to VDOT, limited access easements along Route 15/29 (James Madison Highway) and Route 687 (Opal Road).
- All right of way, engineering, construction, and necessary safety improvements shall meet all VDOT standards and requirements.
- All costs of any engineering, construction or safety improvements will be borne by the requestor.

Recommendation: VDOT recommends the approval of the proposed LACCs subject to the referenced conditions and facts. VDOT further recommends that the Commissioner be authorized to take all actions and execute all documentation necessary to implement the LACCs.

Action Required by CTB: Virginia Code § 33.2-401 requires a majority vote of the CTB approving the recommended LACCs. The CTB will be presented with a resolution for a formal vote.

Result, if Approved: The project will move forward as proposed and the Commissioner of Highways will be authorized to take all actions necessary to comply with this resolution.

Options: Approve, Deny, or Defer.

Public Comments/Reactions: Two questions or comments were received, neither of noted any preference for or against the project. The questions or comments were answered/resolved by District staff.



DEPARTMENT OF TRANSPORTATION 1401 EAST BROAD STREET RICHMOND, VIRGINIA 23219-2000

Stephen C. Brich, P.E. COMMISSIONER July 1, 2020

The Honorable Shannon Valentine

The Honorable Stephen C. Brich, P. E.

The Honorable Jennifer Mitchell

The Honorable Jerry L. Stinson II

The Honorable Mary H. Hynes

The Honorable Alison DeTuncq

The Honorable Bert Dodson, Jr.

The Honorable W. Sheppard Miller III

The Honorable Carlos M. Brown

The Honorable Cedric Bernard Rucker

The Honorable Stephen A. Johnsen

The Honorable F. Dixon Whitworth, Jr.

The Honorable E. Scott Kasprowicz

The Honorable Raymond D. Smoot Jr.

The Honorable Marty Williams

The Honorable John Malbon

The Honorable Greg Yates

Subject: Approval of Limited Access Control Change (LACC) for Route 15/29 (James Madison Highway)

Dear Commonwealth Transportation Board Members:

The Department has received a request for your consideration from VVA – Opal, LLC for a break in the limited access control along Route 15/29 (James Madison Highway), for the construction of a right in and right out commercial entrance, to serve as direct access to and from their convenience store and gas station, Royal Farms, approximately 350 feet south of the Route 15/29 (James Madison Highway) and Route 687 (Opal Road) intersection, onto the proposed limited access right of way for Route 15/29 (James Madison Highway), requiring the extension of limited access and closure of two entrances along Route 15/29 (James Madison Highway) and extension of limited access and closure of a third entrance along Route 687 (Opal Road). The Department's staff has determined there will be minimal impact on the operation to Route 15/29 (James Madison Highway) and that the proposed LACCs are appropriate from a design, safety and traffic control standpoint.

The request meets the engineering criteria and guidelines set forth in Title 24, Agency 30, Chapter 401 of the Virginia Administrative Code. I have reviewed the Staff's recommendations, and determined that approving the limited access control changes will not adversely affect the safety or operation of the affected highway network. I have determined that this request should be considered by the Board.

Sincerely,

Barton A. Thrasher, P.E. Chief Engineer



DEPARTMENT OF TRANSPORTATION

1401 East Broad Street Richmond, Virginia 23219

Stephen C. Brich, P.E. Commissioner

June 24, 2020

MEMORANDUM

To: Barton A. Thrasher, P.E.

Chief Engineer

From: Lori A. Snider

State Right of Way and Utilities Director

RE: Limited Access Control Changes Request

Route 15/29 (James Madison Highway), Fauquier County

The above referenced limited access control changes request and supplemental documents are attached for your review. The requestor seeks a break in the limited access control along Route 15/29 (James Madison Highway) for the construction of a right in and right out commercial entrance to serve as direct access to and from their convenience store and gas station, Royal Farms, onto the proposed limited access right of way for Route 15/29 (James Madison Highway), requiring the extension of limited access and closure of two entrances along Route 15/29 (James Madison Highway) and extension of limited access and closure of a third entrance along Route 687 (Opal Road).

I concur with the District's recommendations and have approved the disposal of the associated limited access easement subject to the approval of the LACCs by the CTB.

Please let me know if you have any questions. Thank you.

RES-19-079

RESOLUTION

A RESOLUTION TO SUPPORT A MODIFICATION OF ACCESS ON JAMES MADISON HIGHWAY (US 15/29) BETWEEN THE OPAL INTERCHANGE AND OPAL ROAD (ROUTE 687) AND ON OPAL ROAD BETWEEN JAMES MADISON HIGHWAY AND AVATAR WAY (ROUTE 868)

WHEREAS, James Madison Highway (US 15/29), as depicted on plans for the Opal Interchange Project 0015-030-117, C-501, in Fauquier County is classified as a "Limited Access Highway" by the Virginia Department of Transportation; and

WHEREAS, the County is considering a proposal for commercial development that includes constructing a new entrance on southbound James Madison Highway in exchange for closing two existing entrances further north on James Madison Highway and a third entrance on Opal Road (Route 687); and

WHEREAS, the Fauquier County Board of Supervisors supports the proposal to modify the existing "Limited Access Line" on James Madison Highway and Opal Road; now, therefore, be it

RESOLVED, by the Fauquier County Board of Supervisors on this 13th day of June 2019, That the Fauquier County Board of Supervisors supports the proposal to modify the existing "Limited Access Line" on James Madison Highway and Opal Road as follows:

- 1. Break the Limited Access Line on James Madison Highway between Station 745+02.06 and Station 746+20.55 to allow for a right-in/right-out entrance on James Madison Highway.
- 2. Extend the northern Limited Access Line on James Madison Highway from its terminus at Station 747+21.84 north to Opal Road, as a result of closing the two existing right-in/right-out entrances on James Madison Highway, and along Opal Road from James Madison Highway west to Avatar Way (Route 868), as a result of closing the entrance on Opal Road.

RESOLVED FURTHER, That the Fauquier County Board of Supervisors hereby requests that the Commonwealth Transportation Board approve this modification to the "Limited Access Line" on James Madison Highway and Opal Road which is necessary to develop this parcel.

A Copy Teste

Paul S. McCulla, County Administrator Clerk to the Board of Supervisors Item 10:

Moved by Mr. Myers, seconded by Mr. White, that

WHEREAS, in accordance with the statutes of the Commonwealth of Virginia and policies of the Commonwealth Transportation Board, a Location Public Hearing was held in the community of Bealton, Virginia, on Wednesday, March 19, 1997, for the purpose of considering the proposed location of Route 15 (Opal Interchange) from 0.910 mile (1.464 km) south intersection of Route 687, to 0.587 mile (0.945 km) north intersection of Route 687, in Fauquier County, State Project 0015-030-117,PE-101, RW201,C501, Federal Project STP-015-7 (); and

WHEREAS, in accordance with the statutes of the Commonwealth of Virginia and policies of the Commonwealth Transportation Board, the location of this project was approved in accordance with the plan as proposed and presented at the said Location Public Hearing as Alternative A by the Department's Engineers; and

WHEREAS, in accordance with the statutes of the Commonwealth of Virginia and policies of the Commonwealth Transportation Board, a Design Hearing was held in the Liberty High School, in the community of Bealton, Virginia, on Tuesday, February 23, 1999, between 5:00 p.m. and 7:00 p.m., for the purpose of considering the proposed major design features of Route 15 (Opal Interchange) from 0.910 mile (I.464 km) south intersection of Route 687, to 0.587 mile (0.945 km) north intersection of Route 687, in Fauquier County, State Project 0015-030-117, PE-101;RW201;C501 Federal Project STP-015-7(); and

WHEREAS, proper notice was given in advance, and all those present were given a full opportunity to express their opinions and recommendations for or against the proposed project as presented, and their statements being duly recorded; and

WHEREAS, the economic, social, and environmental effects of the proposed project have been examined and given proper consideration, and this evidence, along with all other, has been carefully reviewed.

NOW, THEREFORE, BE IT RESOLVED that the major design features for the roadway section of this project be approved as presented at the Design Public Hearing.

BE IT FURTHER RESOLVED that Route 15/29 and Route 17 Interchange be designated as a Limited Access Highway from Station 697+00.75, Route 15/29, to Station 710+91.607, Route 15/29, in accordance with the statutes of Virginia and in accordance with the Commonwealth Transportation Board Policies.

Motion certied.

•••

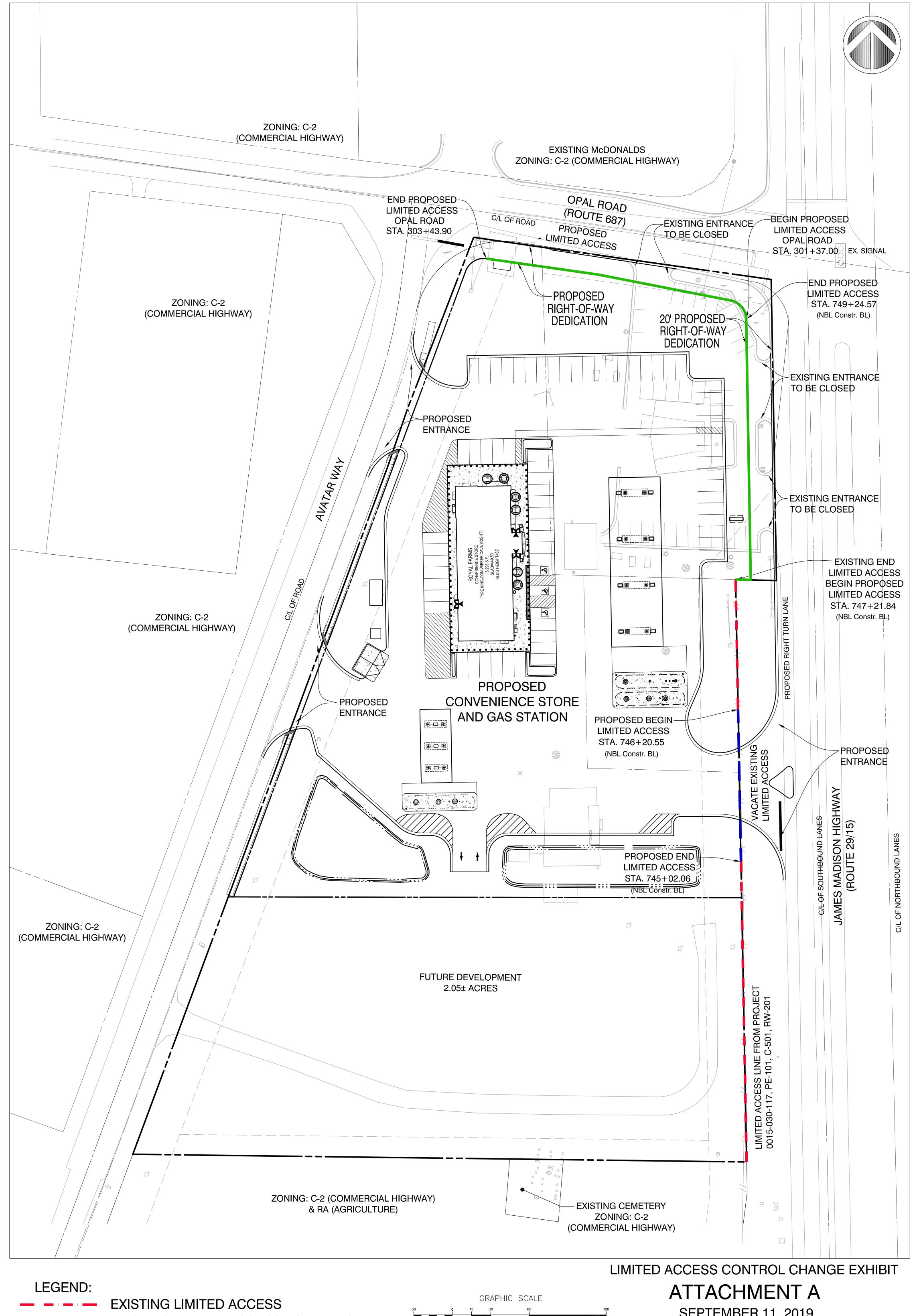
Moved by Mr. Humphreys, seconded by Mr. Folkes, that

WHEREAS, in accordance with the statutes of the Commonwealth of Virginia and policies of the Commonwealth Transportation Board, a Location Public Hearing was held in Gloucester County, Virginia on Tuesday, April 9, 1996, for the purpose of considering the proposed location of Route 614 from Gum Fork Road (Route 631) to Cedar Bush Road (Route 633), in Gloucester County, State Project 0614-036-111 C-502, D-605; and

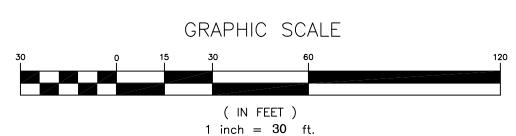
WHEREAS, in accordance with the statutes of the Commonwealth of Virginia and policies of the Commonwealth Transportation Board, the location of this project was approved on October 16, 1996, in accordance with the plan as proposed and presented at the said Location Public Hearing on the existing alignment with the inclusion of Line "D" at Haynes Mill Pond, with modification in the design phase to shift the alignment to the north in the area of Carter Creek to lessen the impacts to adjacent wetlands; and

WHEREAS, in accordance with the statutes of the Commonwealth of Virginia and policies of the Commonwealth Thansportation Board, a Design Public Hearing was held in the Page Middle School, located in Gloucester County, Virginia, on Tuesday, April 13, 1999, between 4:00 p.m. and 7:00 p.m., for the purpose of considering the proposed major design features of Hickory Fork Road (Route 614) from Gum Fork Road (Route 631) to Cadar Bush Road (Route 633) in Gloucester County, State Project 0814-036-111,C-502,B-605; and

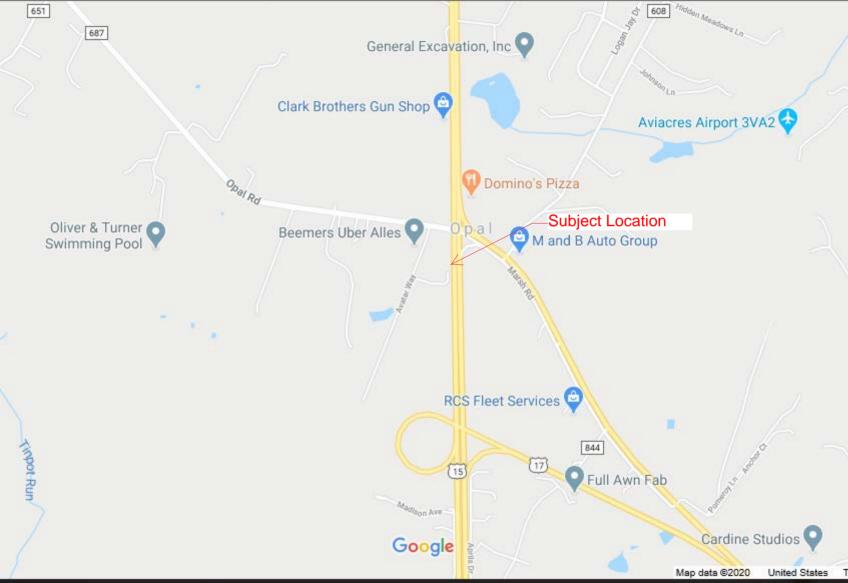
WHEREAS, proper notice was given in advance, and all those present were given a full opportunity to express their opinions and recommendations for or against the proposed project as presented, and their statements being duly recorded; and



EXISTING LIMITED ACCESS TO BE VACATED PROPOSED LIMITED ACCESS

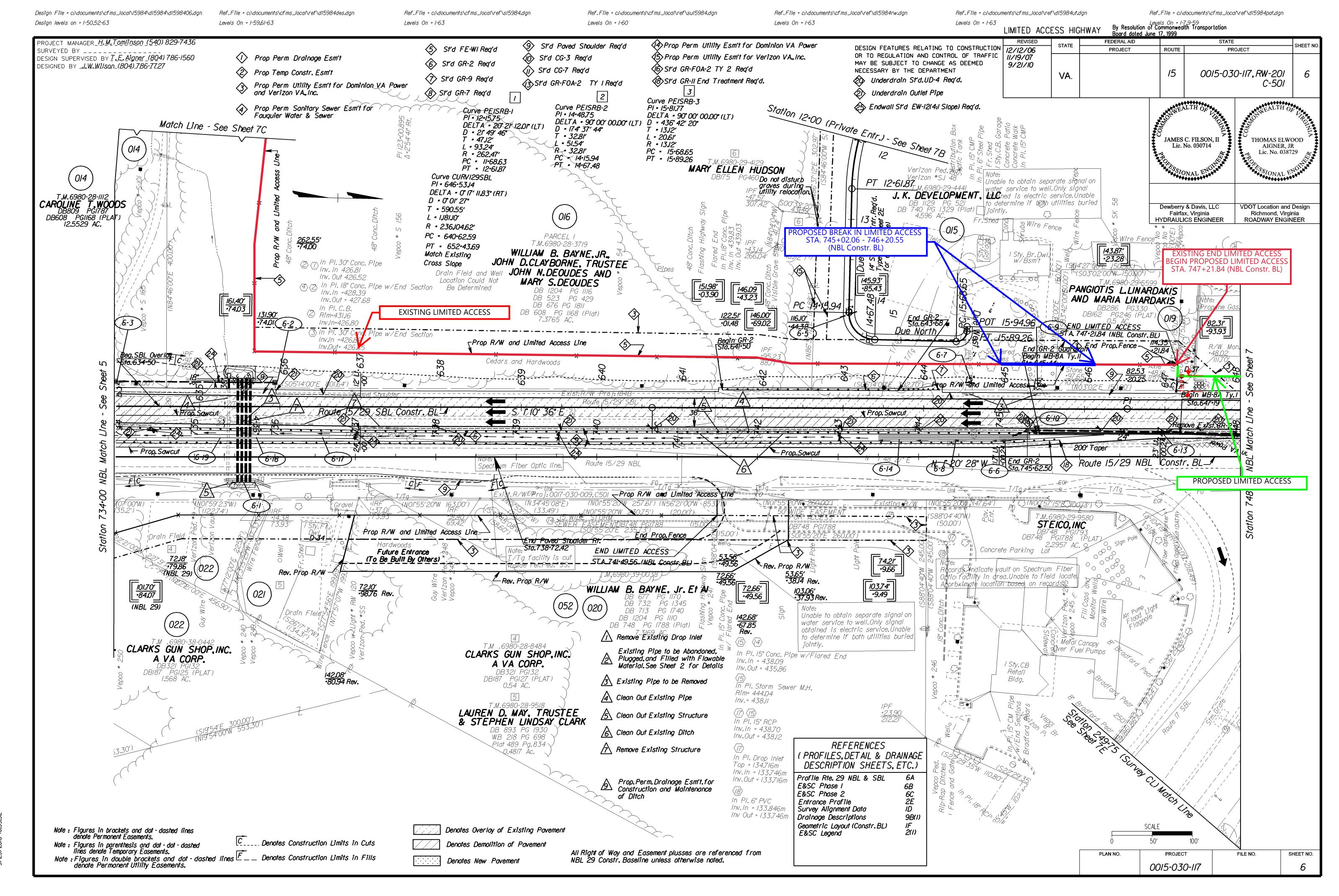


SEPTEMBER 11, 2019 REV: DECEMBER 9, 2019 MARCH 12, 2020



LIMITED ACCESS HIGHWAY

By Resolution of the Commonwealth Transportation
Board, dated June 17, 1999 FEDERAL AID STATE PROJECT PROJECT ROUTE FOR INDEX OF SHEETS SEE SHEET 1A FHWA-DATA-12103 (F0)0015-030-117 STP-015-7(***) 15 See Tabulation Below For Section Numbers See Tabulation Below For Section Numbers THIS PROJECT WAS DEVELOPED UTILIZING THE DEPARTMENT'S ENGINEERING COMMONWEALTH OF VIRGINIA FUNCTIONAL CLASSIFICATION AND TRAFFIC DATA DESIGN PACKAGE (GEOPAK). GEOPAK Computer Identification No. 15984 RURAL OTHER PRINCIPAL ARTERIAL -DIVIDED- ROLLING DEPARTMENT OF TRANSPORTATION Intersection Improvements at 15/29 and 17 (Interchange) Route 15/29 Route 17 50 MPH Min. Design Speed 60 MPH Min. Design Speed ADT (2009) 46,200 22,100 PLAN AND PROFILE OF PROPOSED ADT (2031) 78,600 39,800 4,580 2,300 D (%) (design hour) 65/35 39/61 STATE HIGHWAY T (%) (design hour) 11 V (MPH) FAUQUIER COUNTY FROM: 0.715 Mi.SOUTH INT.ROUTE 687 TO: 0.006 Mi. SOUTH INT.ROUTE 687 *See Plan and Profile sheets for Horizontal and Vertical Curve Design Speed RECOMMENDED FOR APPROVAL FOR RIGHT OF WAY ACQUISITION TOTAL TAKE FOR PARCELS 009 | 010 | 012 | 013 | 021 .E. Aigner (804) 786-1560 (804) 786-7727 -0015-030-117, RW-201 Mohammad Mirshahi
STATE LOCATION AND DESIGN ENGINEER - 0015-030-47, PE-101, C-501 12/8/05 Barbara W. Reese
CHIEF FINANCIAL OFFICER SW Loop APPROVED FOR RIGHT OF WAY ACQUISITION Route 15/29 SBL 12/9/05 Gregory A. Whirley
DATE COMMISSIONER CONVENTIONAL SIGNS To Culpeper STATE LINE Route 15/29 NBL COUNTY LINE CITY, TOWN OR VILLAGE RIGHT OF WAY LINE RECOMMENDED FOR APPROVAL FENCE LINE FOR RIGHT OF WAY ACQUISITION To Warrenton -----UNFENCED PROPERTY LINE (PARTIAL TAKES) FENCED PROPERTY LINE WATER LINE PROGRAMMING DIVISION DIRECTOR _______ SANITARY SEWER LINE RVISE GAS LINE ELECTRIC UNDERGROUND CABLE TRAVELED WAY. _____ 4/13/07 | Mohammad Mirshahi REFERENCE GUARD RAIL 135 DATE STATE LOCATION AND DESIGN ENGINEER RETAINING WALL ROUTE 15/29 NBL STA.749.61.92 CONST.CL RAILROADS CONN. ROUTE 687 STA. 300-42.83 \geq | Barbara W. Reese BASE OR SURVEY LINE CHIEF FINANCIAL OFFICER -------T EE SI Malcolm T. Kerley LEVEE OR EMBANKMENT CHIEF ENGINEER PRO. SUR. DESIG **BRIDGES** EXCEPTIONS TO DESIGN SPEED **CULVERTS** DROP INLET APPROVED FOR RIGHT OF WAY ACQUISITION D======= Roadway Sta. To Sta. Design Speed Reasons for Approval Date POWER POLES **- - - -**TELEPHONE OR TELEGRAPH POLES • • • • • Exception 4/20/07 | David S.Ekern TELEPHONE OR TELEGRAPH LINES HEDGE COMMISSIONER Route 844 11+22.65 to 14+22.12 25 Design Speed 6/17/10 TREES -0 0 0 0 **HEAVY WOODS** Route 17 Connector 600+12.15 to 604+00 20 Design Speed 6/17/10 α **GROUND ELEVATION** DATUM LINE RECOMMENDED FOR APPROVAL FOR CONSTRUCTION GRADE ELEVATION DATUM LINE % 5/25/10 | Diane L. Mitchell THE COMPLETE ELECTRONIC PDF VERSION OF THE PLAN ASSEMBLY PROGRAMMING DIVISION DIRECTOR SCALE AS AWARDED, HAS BEEN SEALED AND SIGNED USING DIGITAL SIGNATURES AND THE OFFICIAL PLAN ASSEMBLY IN ELECTRONIC *5/27/10* | Mohammad Mirshahi 600 FORMAT IS STORED IN THE VDOT CENTRAL OFFICE PLAN LIBRARY, STATE LOCATION AND DESIGN ENGINEER REVISED INLCUDING ALL SUBSEQUENT REVISIONS, WILL BE THE OFFICIAL CONSTRUCTION PLANS. FOR INFORMATION RELATIVE TO ELECTRONIC 6/1/10 Kendal R. Walus Population Fauguier County 55,185 (2000 Census) FILES AND LAYERED PLANS, SEE THE GENERAL NOTES. STATE STRUCTURE AND BRIDGE ENGINEER DATE LENGTH INCLUDING LENGTH EXCLUDING DESIGN FEATURES RELATING TO CONSTRUCTION OR TO REGULATION **EQUALITIES** FEDERAL AID TYPE PPMS BRIDGE(S) BRIDGE(S) **PROJECT** SECTION DESCRIPTION 6/3/10 Reta Busher PROJECT AND CONTROL OF TRAFFIC MAY BE SUBJECT TO CHANGE AS DEEMED PROJECT PROJECT NO. CODE NO. CHIEF FINANCIAL OFFICER DATE FEET NECESSARY BY THE DEPARTMENT. FEET MILES FEET MILES STP-030-7(044) 1000 | 15984 |From: 0.715 Mi S. Int. Route 687 THIS PROJECT IS TO BE CONSTRUCTED IN ACCORDANCE WITH THE C-501 N/A 3748.680 0.710 3748.680 0.710 CONST. APPROVED FOR CONSTRUCTION To: 0.006 Mi. S. Int. Route 687 DEPARTMENT'S 2007 ROAD AND BRIDGE SPECIFICATIONS, 2008 ROAD AND BRIDGE STANDARDS, 2005 WORK AREA PROTECTION MANUAL AND PREL. ENGR. From: 0.715 MiS. Int. Route 687 PE-101 STP-015-7(001) 15984 3748.680 3748.680 0.710 N/A 0.710 Thomas W. Pelnik, III for 6/3/10 AS AMENDED BY CONTRACT PROVISIONS AND THE COMPLETE To: 0.006 Mi. S. Int. Route 687 CHIEF ENGINEER ELECTRONIC .PDF VERSION OF THE PLAN ASSEMBLY. From: 0.988 MiS. Int. Route 687 1.328 1.328 RW-201 STP-015-7(002) 15984 N/A 7010.740 7010.740 ALL CURVES ARE TO BE SUPERELEVATED, TRANSITIONED AND To: 0.340 MiN. Int. Route 687 APPROVED WIDENED IN ACCORDANCE WITH STANDARD TC-5.01R, EXCEPT STP-030-7(044) | X781-SN | 15984 Reloc. Rte. 17 SBL over N/A 256 0.048 282-23 WHERE OTHERWISE NOTED. DIVISION ADMINISTRATOR Rte. 15/29 THE ORIGINAL APPROVED TITLE SHEET(S), INCLUDING ORIGINAL FEDERAL HIGHWAY ADMINISTRATION SIGNATURES, ARE FILED IN THE VDOT CENTRAL OFFICE PLAN LIBRARY PREL. ENGR. Reloc. Rte. 17 SBL over U.S. DEPARTMENT OF TRANSPORTATION PE-102 STP-015-7(001) 15984 256 0.048 N/A ANY MISUSE OF ELECTRONIC FILES, INCLUDING SCANNED SIGNATURES, Rte. 15/29 Copyright 2006 , Commonwealth of Virginia IS ILLEGAL AND ENFORCED TO THE FULL EXTENT OF THE LAW. PROJECT FILE NO. SHEET NO. PROJECT LENGTH BASED ON RTE. 29 NBL CONSTRUCTION BASELINE. CODE NO. 6010 0015-030-117



Ref.File = c:\documents\cfms_local\ref\sul5984.dgn

Ref.File = c:\documents\cfms_local\ref\dl5984rw.dgn

Ref.File = c:\documents\cfms_local\ref\dl5984ut.dgn

Ref.File = c:\documents\cfms_local\ref\s15984.dgn

Ref.File = c:\documents\cfms_local\ref\dl5984pat.dgn

Design File = c:\documents\cfms_local\\5984\dl5984\dl598407.dgn

Ref.File = c:\documents\cfms_local\ref\dl5984des.dgn

