

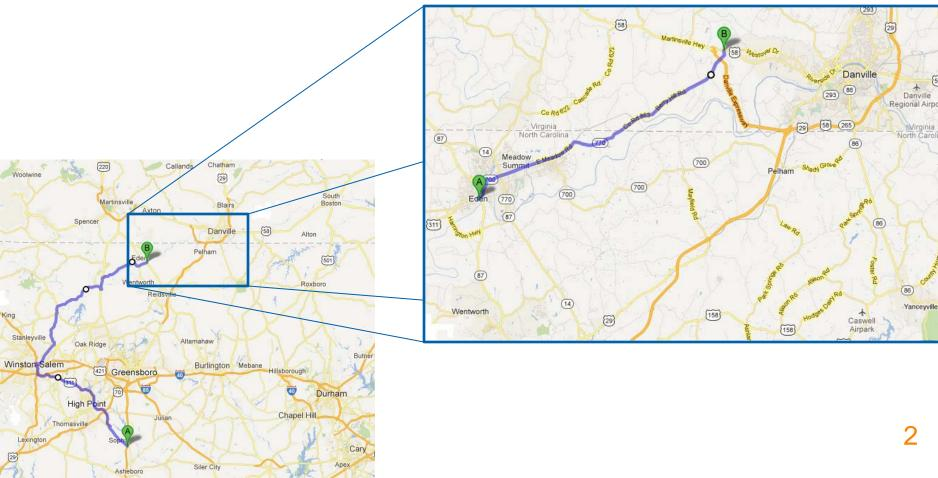
Rte 863 Pittsylvania Secondary System to Primary System Transfer

June 20, 2012 **Robert W. Hofrichter** Assistant Administrator Transportation and Mobility Planning Division Request

NC DOT request

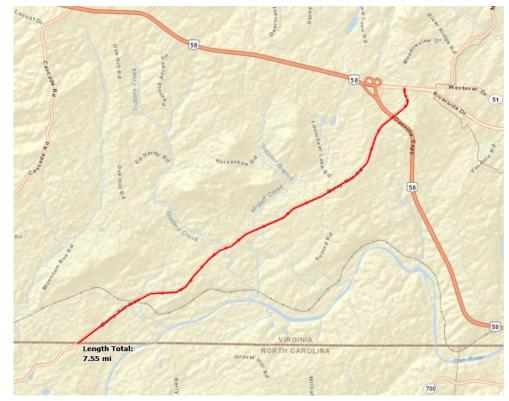
DOT

- NC DOT desires to connect Eden, NC, with Danville, VA, via extension of US Route 311
- Requires re-designation of NC Rte 770 and VA Rte 863
- Pittsylvania County passed resolution supporting transfer



Berry Hill Road, Pittsylvania County Rte 863

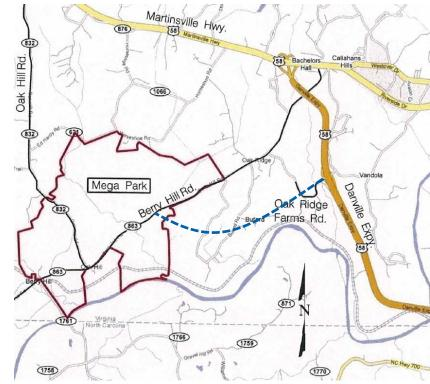
- From NC State Line to Rte 58 (Business)
 - 2-lane highway
 - Rural Major Collector / Urban Minor Arterial
 - 55 MPH speed limit (45 MPH for trucks)
 - 2,200 to 2,700 VPD
 - Virginia section is approximately 7.6 miles long



VDOT

Berry Hill Road, Pittsylvania County Rte 863 (cont'd)

- Activities along Rte 863
 - Mega Park Development
 - Industrial park
 - 3200-acre site
 - Estimated 11,500 employees at full build-out
 - Revenue Sharing Project to connect Berry Hill Road with Rte 58 Bypass at Oak Ridge Farm Road



Authority

Transfers from secondary to primary system authorized by § 33.1-34 of the Code of Virginia

Subsection A

- CTB approval required
- Limited to 50 centerline miles each year

Criteria Set by DPM 8 - 1 (CTB Resolution of Dec 1998)

- Must meet majority of following criteria
 - Serves as link between interstate or intrastate highways
 - Serves site of historic or scenic interest
 - Connects county seats
 - Minimum traffic volume of 2,000 VPD
 - Minimum of 7% out-of-state vehicles
 - Minimum of 20% light and medium duty trucks
 - Minimum of 2% tractor-trailers and buses
 - Minimum of 20% trips with length 25+ miles
 - Minimum of 5% trips with length 100+ miles

VDOT

Study Results

Criteria	Rte 683
Link Between Highways	Meets
Sites of Historic/Scenic Interest	Meets
Connects County Seats	Partial
2,000 VPD or Greater	Meets
7% or More Out of State	Meets
20% or More Light/Medium	
Trucks	Meets
2% or More Tractor-	
Trailers/Buses	Meets
	Not
20% or More Trips of 25+ Miles	Studied
5% or More Trips of 100 - Miles	Not
5% or More Trips of 100+ Miles	Studied

Some criteria were not studied due to cost considerations

"Partial" means facility provides connection between regional population centers and, via existing US Rte 311, to county seat in NC.

Impact of Transfer

- Construction Formula Allocations (negligible)
- Maintenance Condition Reporting (negligible)
- FY2013 Secondary-to-Primary Transfers
 - Reduces other available mileage CTB may transfer in FY2013 to ~42.4 miles
- Operations

- Cost of revising signing (route markers, directional signing, interchange signing)
- \$20,000 (est.)

Next Steps

• Resolution for transfer considered by CTB in FY2013

DOT

- NC DOT and VDOT to submit US Route designation to AASHTO
- Decide what to do with existing (state) Route 311 in Salem District